

education

Department:
Education
North West Provincial Government
REPUBLIC OF SOUTH AFRICA

PROVINCIAL ASSESSMENT

GRADE 6

SOCIAL SCIENCES (GEOGRAPHY) JUNE 2024

MARKS: 40

TIME: 1 hour

DISTRICT :

QUESTION	TOTAL MARKS	LEARNER'S MARKS
1. Map skills	15	
2. Trade	25	
TOTAL	40	

This question paper consists of 10 pages.

INSTRUCTIONS AND INFORMATION

Read the following instructions carefully before answering the questions.

- 1. Answer ALL the questions.
- 2. Write ALL the answers in the space provided.
- 3. Present your answers according to the instructions for each question.
- 4. SECTION A: Term 1 content

SECTION B: Term 2 content

5. Write neatly and legibly.

SECTION A: MAP SKILLS

QUESTION 1

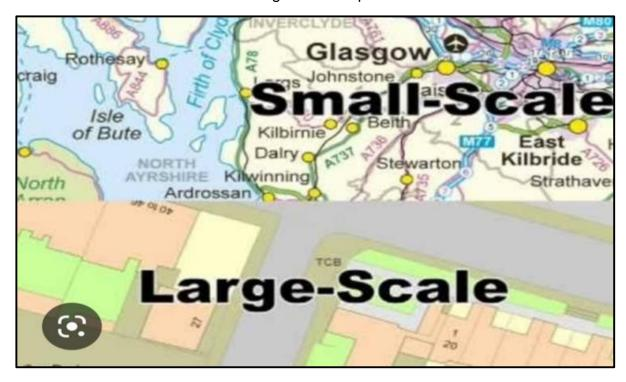
1.1	Circle the correct answer e.g. 1.1.4	$\left(A\right)$

- 1.1.1 The line that divides the earth into northern and southern hemispheres.
 - A Meridian
 - B North pole
 - C Equator
 - D South Pole (1)
- 1.1.2 The parallel lines that run from the east to the west around the earth.
 - A Latitudes
 - B Horizontals
 - C Equatorial
 - D Degrees (1)
- 1.1.3 The lines of longitude are also known as ...
 - A Greenwhich lines.
 - B Longitudinal lines.
 - C Vertical lines.
 - D Meridian lines. (1)

 $(3 \times 1) (3)$

1.2 Study the MAP below and answer the questions that follow.

FIGURE 1.2: Small Scale and Large scale map.

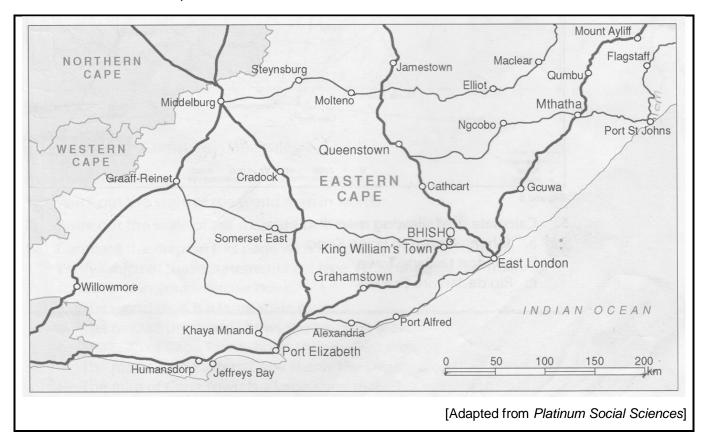


[From: http://www.geo.hunter.cuny.edu/~jochen/gtech361/lectures/lecture02]

1.2.1	What is the difference between the small and large scale maps?			
	Small scale map			
	Large scale map			

1.3 Study the MAP below and answer the questions follow.

FIGURE 1.3: Map of the eastern side of South Africa.



Define the term Scale.	(2)
Using the map scale, measure and calculate the distance from Graaff-Reinet to East London. (3 x 1)	(3)
Which type of scale is used on the map? FIGURE 1.3	(1)
Identify the ocean on the map above.	(1)
	Using the map scale, measure and calculate the distance from Graaff-

1.4 Study the INDEX below and answer the questions that follow.

FIGURE 1.4: Atlas index

		Co	ntents
Map skills		Political	30 - 31
Map symbols	4-5	Climate and vegetation	32 - 33
Direction	6	Population	34 - 35
Lines of latitude and longitude	ude 7	so uset test eds no si t	
Scale	8-9	The continents and the Pa	acific
South Africa		Africa - political	36
Physical	10 -11	Africa - physical	37
Political	12 -13	Asia	38
Climate	14	Europe	39
Vegetation	14		
Agriculture	15	Australia and New Zealand	
Mining and minerals	15	North America	41
South Africa's provinces		South America	42
South Africa's provinces Northern Cape	16 – 17	Pacific Ocean and Islands	43
Western Cape	18 – 19	Antarctica	44
Eastern Cape	20 - 21	Antarotica	
KwaZulu-Natal	22	Earth in space	
Mpumalanga	23	The solar system	45
Limpopo	24	나는 사람들은 사람들이 아니는 사람들이 하는 것이 없는 것이 없는 것이 없는 것이 없는 것이 없는 것이 없다면	46
North West	25	Seasons and time zones	art draw all
Free State	26	The moon	47
Gauteng	27	Index	
World		Index of place names	48 - 52
Physical	28 - 29	maex of place names	
		[Taken from Platinum Social Scier	nces
Grade 6]			

1.4.1	How	many pages does this atlas have?	(1)
1.4.2	In wh	nich pages do we find the following information? North West	(1)
	(b)	Mining and minerals	(1) [15]

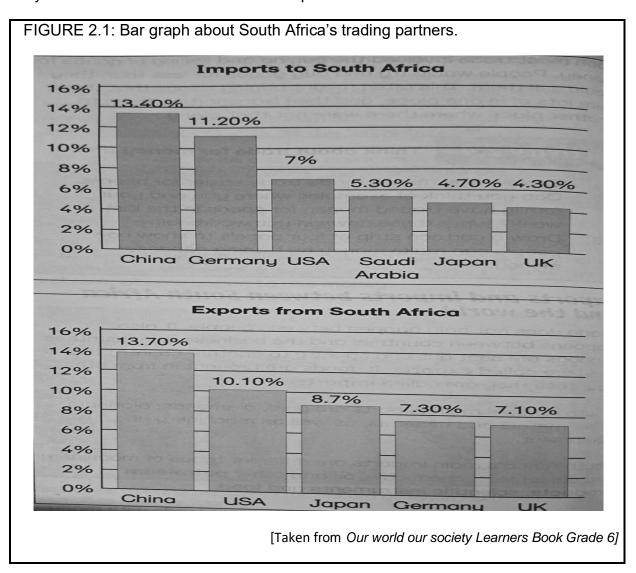
TOTAL SECTION A:

15

SECTION B: TRADE

QUESTION 2

Study the GRAPH below and the answer questions that follow.



2.1 Define the following terms:

2.1.1	Trade:	(2 x 1) (2)
2.1.2	Imports:	(2 x 1) (2)

		Fresh Fruit, Machinery, Gold, Clothing materials Manufactured goods
2.4	Class	ify the following into raw materials and manufactured goods.
	2.3.2	Provide reason for your answer in question 2.3.1 above? (2 x 1) 2
	2.3.1	Do you think it is better to export more or import more? (
2.3	Expor	t more versus import more:
	2.2.3	Identify ONE country which imports to South Africa but do not export. Refer to the graph above.
	2.2.2	How much is the percentage of the exports of the country mentioned above in question 2.2.1
	2.2.1	Which country is the biggest trading partner with South Africa? (

Raw materials	Manufactured goods
2.4.1	2.4.3
2.4.2	2.4.4

(4 x 1) (4)

2.5 Read the CASE STUDY on *Exploitation in the work place* and answer the questions that follow.

Children are often exploited and abused in clothing sweatshop.

Amitosh Pravesh who is a 10-year-old boy from India. He works 16 hours a day handsewing clothing which is sold in supermarkets in Europe and America.

"I was bought from my parents' village. My father was paid a fee for me. I've been told I have to work off the fee the owner paid for me so I can go home, but I am working for free. The supervisor has told me because I am learning I don't get paid. It has been like this for four months.'

Last week, we spent four days working from dawn until about one o'clock in the morning of the following day. I was so tired I felt sick. If any of us cried, we were hit with a rubber pipe. Some of us had oily cloths stuffed in our mouths as punishment."

[Adapted from Our World Our Society Social Sciences, Gr 6]

2.5.1	Nan	ne the country where Amitosh Pravesh is from?	
			(1)
2.5.2	How	v old is Amitosh Pravesh?	
			(1)
2.5.3	Fill i	n the missing words:	
	Han	d made clothing is sold in supermarkets in	
	and	(1 x 2)	(2)
2.5.4		re whether the following statements are TRUE or FALSE , 2.5.4 C True.	
	(a)	Exploitation at work is when people are treated in an unfair way.	
			(1)
	(b)	In an unfair trade people are paid higher wages.	(1)
			(1)

6	In a paragraph of about FIVE lines discuss how people like Amitosh Pravesh		
	being exploited in their work places?	(5 x 1) (5)	
		[25]	

TOTAL SECTION B: 25
GRAND TOTAL: 40